



DB SCHENKER*smartbox* ECITL 2010 Bremen



Corp. Product Management Ocean Freight

Christopher Regenhardt

Schenker AG, Head Office

Bremen, November 2010





- Product description
- Web Application

Sample Customer Reports

■ Facts and Benefits







DB Schenker Logistics



Integrated transport and logistics services

- Operation of global networks
- Expertise in specific industries,
 e.g. automotive, electronics,
 consumer goods
- Strong brand with global door-to-door service

DB Schenker Logistics Service Portfolio



No. 1 in European Land transport

- 800 offices in 36 countries
- 70 million consignments p.a.
- approx. 32,000 regular services per week



No. 2 in global Air Freight

- More than 700 sites worldwide
- 800 freight flights p.a.
- 1 million tons airfreight volume p.a.



No. 3 in global Ocean Freight

■ 1.4 million TEU¹ ocean freight volume p.a.



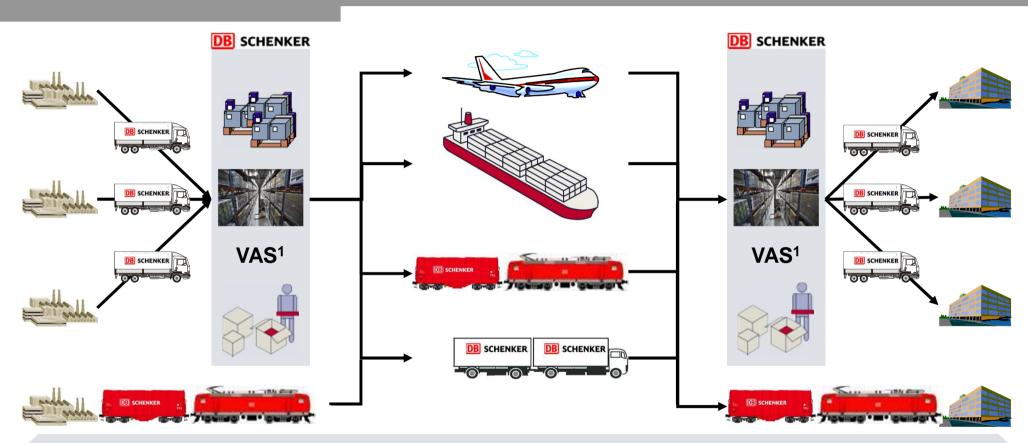
No. 5 in global Contract Logistics

- 500 offices in more than 50 countries
- More than 4 million m² warehousing space





Delivering Solutions - DB Schenker offers customers integrated logistics chains from a single source



Door-to-door solutions, tracking

Supply chain management

Key account management



¹ Value added services DB Schenker, Christopher Regenhardt





- The following parameters are monitored by DB SCHENKER *smartbox* worldwide 24 hours a day 365 days a year:
 - Geographical position (via Global Positioning System GPS)
 - Temperature inside the container
 - Humidity inside the container
 - Light influx
 - Tilt level
 - G-force impact
 - Door status (open closed)
 - Movement inside the container

■ The collected data are transmitted via mobile communication networks (GSM) to the web portal:

www.dbschenkersmartbox.com





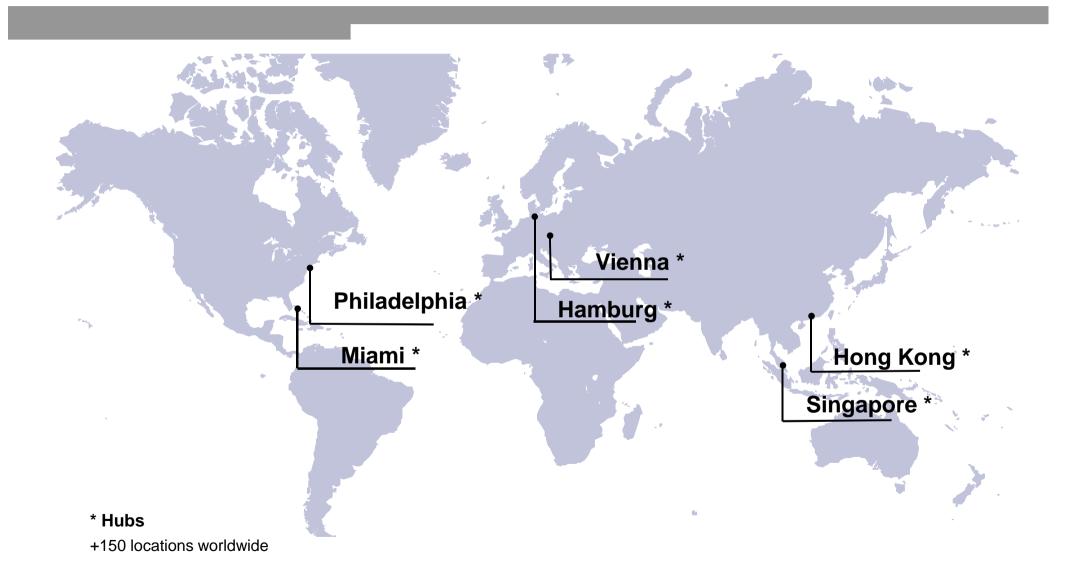
Further related services and features are:

- Reverse Logistics of device via air freight (worldwide network)
- Consulting and Business Case analysis
- Customized reports and statistics
- System accessible via Customer Information System
- Marketing support and press announcements
- Optional security center solution



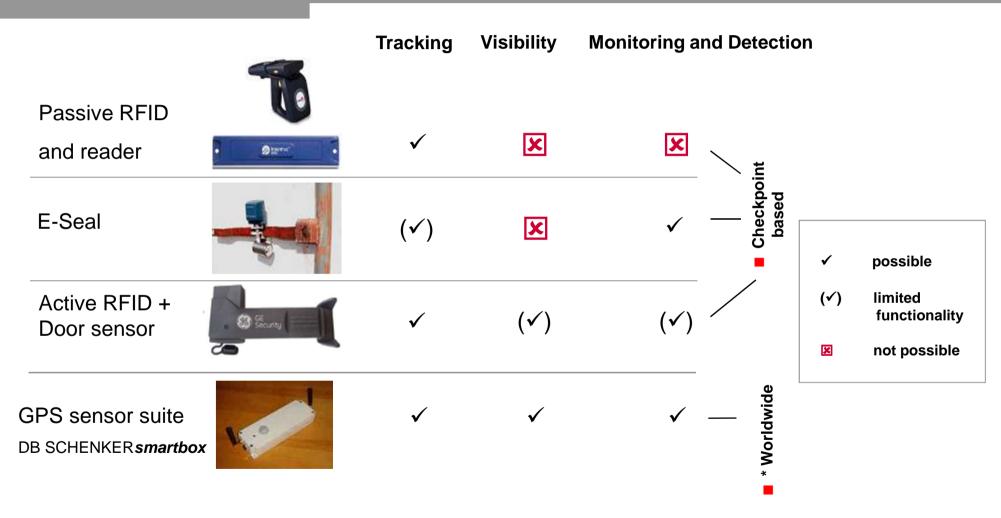


DB SCHENKER*marineparts*Reverse Logistics





DB SCHENKER*smartbox* Evaluated Technologies



^{*} Depending on coverage of mobile and/or satellite network

DB SCHENKER *smartbox* Device evolution



Initial Prototypes 2001-2003





Solar cellsSeparate inside and outside

Generation **CMD410** 2004-2005



- 4 parts (Module, Battery, Antenna, Door magnet)
- Cables required
- Tested in "Operations Safe Commerce"

Generation **CMD420** 2006-2009



- Quick setup
- Cables visible, but not in the way
- Just 2 parts (separate door magnet required)
- Light weight
- Small size


Generation **CMD500** Launch Q4/2009




- No visible cables
- Just one part
- Extremely quick setup
- Extremely **light** weight
- Extremely **small** size
- High functionality based on 4-year joint DB SCHENKERsmartbox experience



DB SCHENKER*smartbox*The current device generation









- Product description
- Web Application

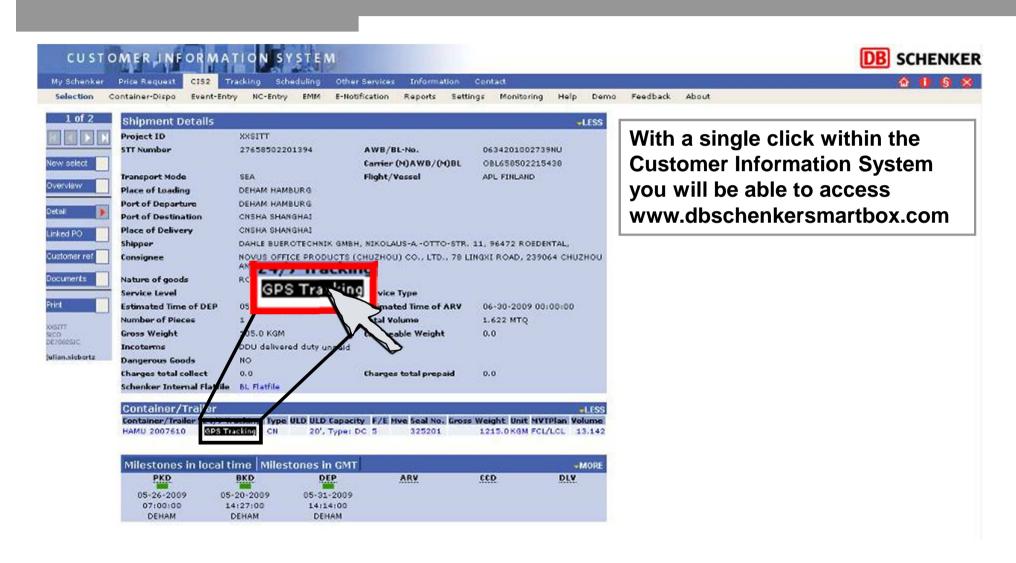
Sample Customer Reports

■ Facts and Benefits



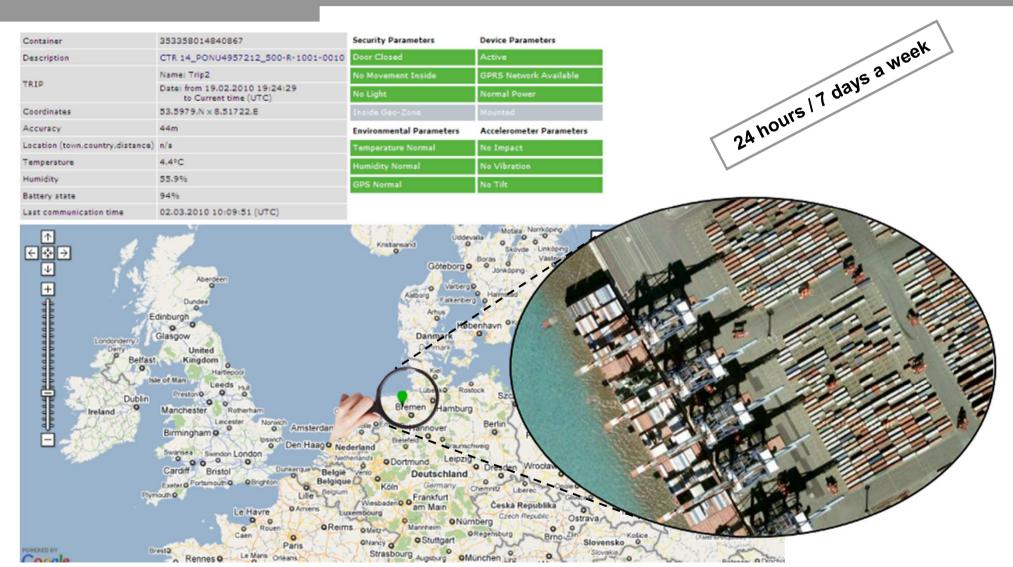


DB SCHENKER *smartbox*Customer Information System (CIS)





DB SCHENKER*smartbox*Customer Information System (CIS)







- Product description
- Web Application

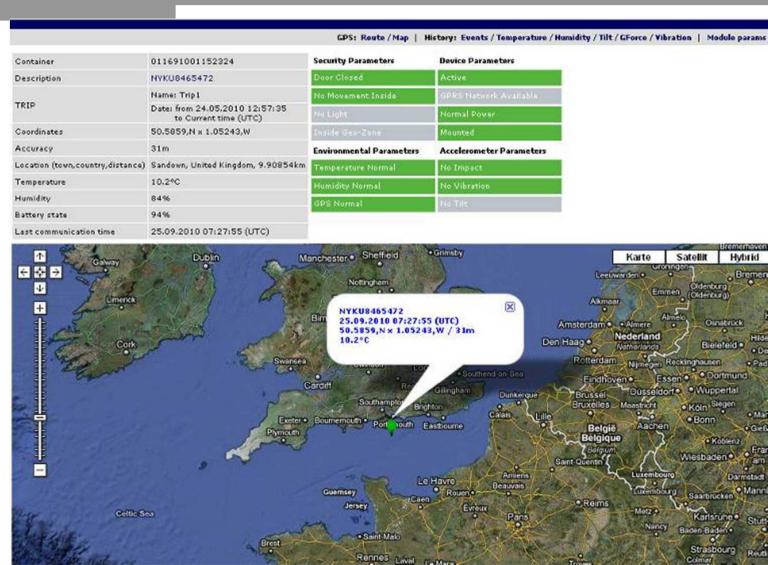
Sample Customer Reports

Facts and Benefits





GPS map of SXXJ0004200 status (Status on Sept 25th)



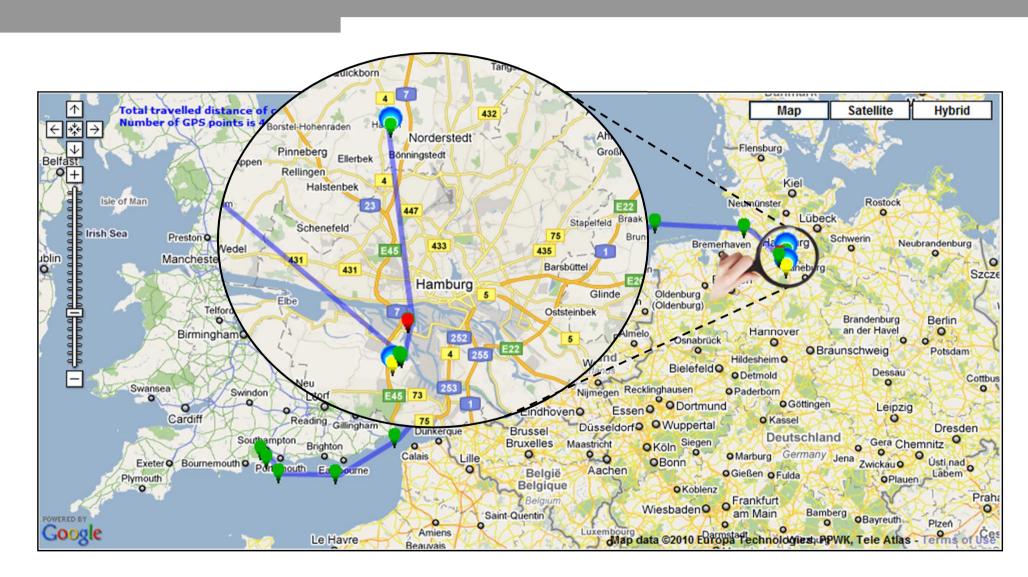






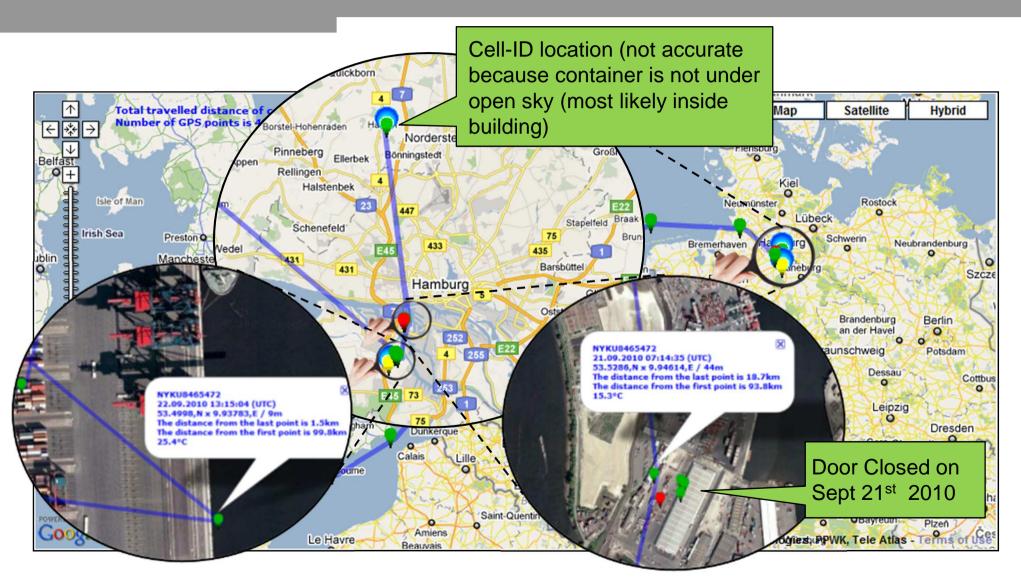






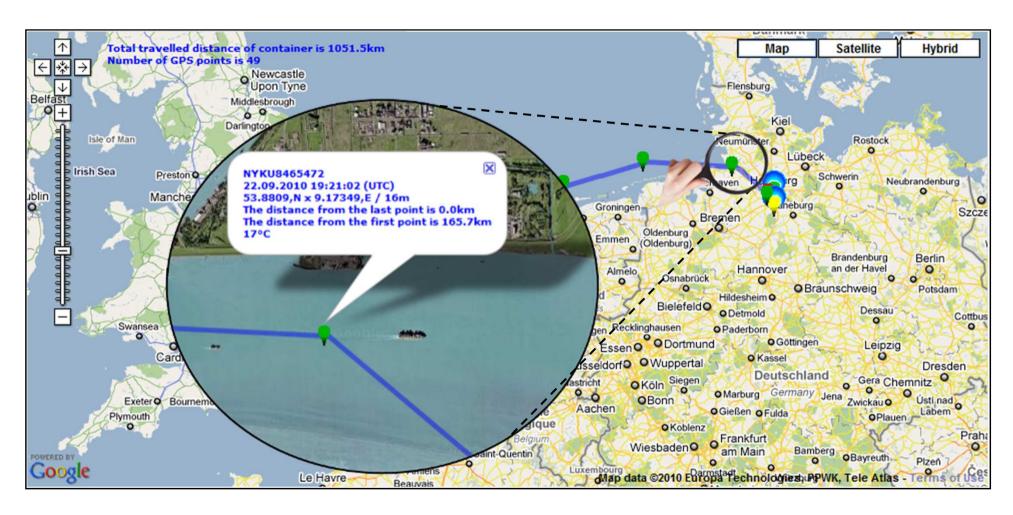
GPS route of SXXJ0004200 (3/5)











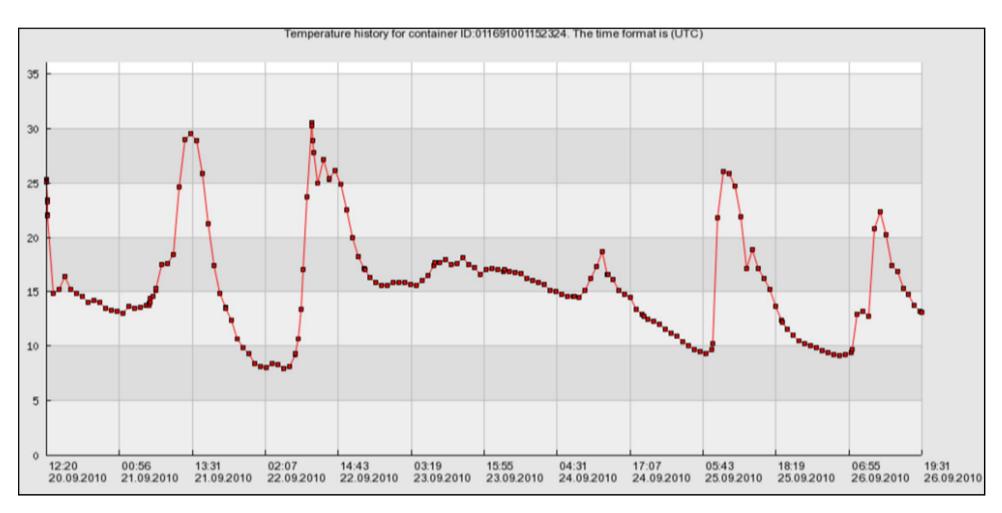






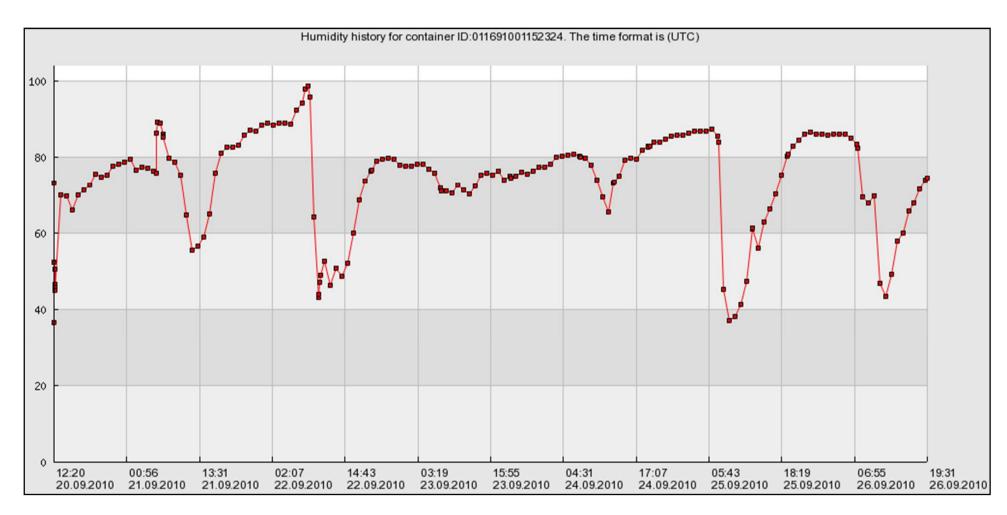






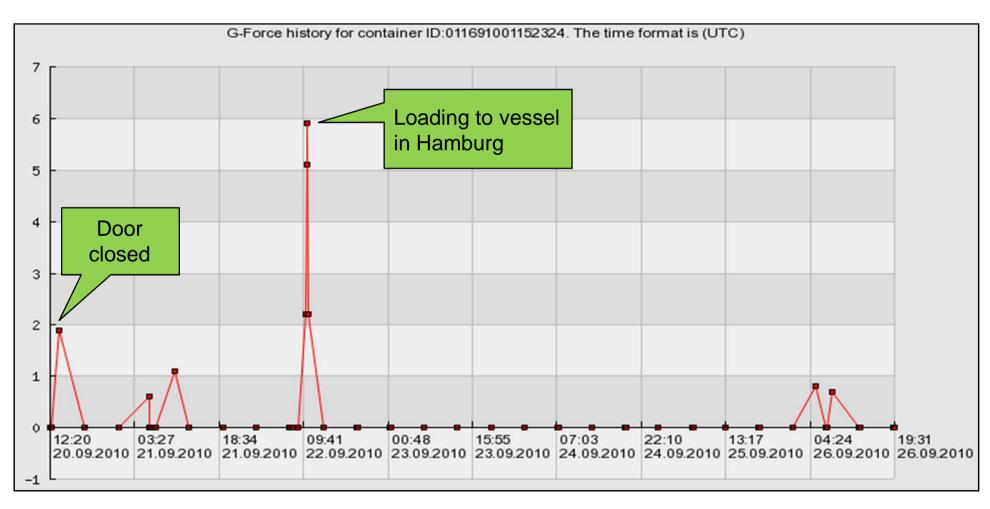
Humdity data of SXXJ0004200



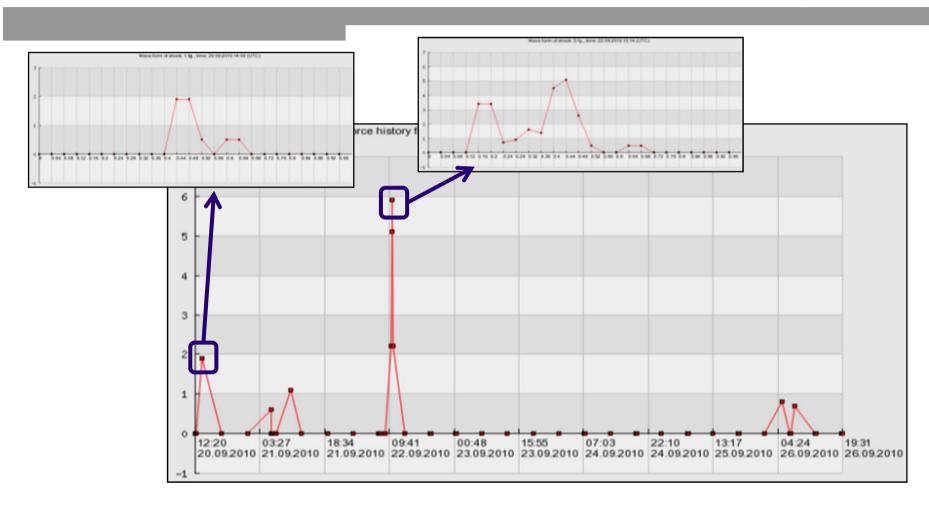
















- Product description
- Web Application

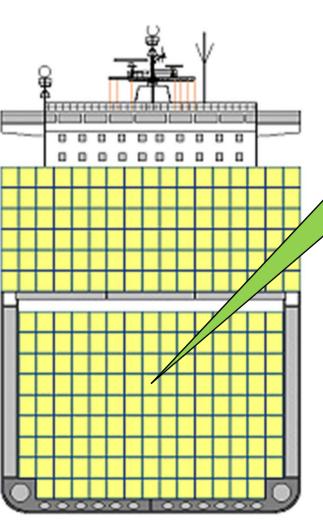
Sample Customer Reports

Facts and Benefits






Possible storage position under deck leaves no view to the satellite networks for GPS data acquisition



Possible location of container on vessel – No chance to get satellite GPS data





Smartbox general functionality overview and requirements during different steps of the supply chain

	GPS position	Security status ¹⁾	Cargo status ²⁾	General Requirements
				✓ GPS needs clear view to sky
				 No GPS available inside of building
				 No GPS available if container stored under deck on vessel
				✓ Data transfer needs GPRS network³)
	Yes, if loaded in			 No communication in open water
				 No communication in countries with no GPRS network
	top rows			✓ All security and cargo status sensors are active during journey ⁴⁾
				 Data is stored and sent during first 12 hour update in area with available

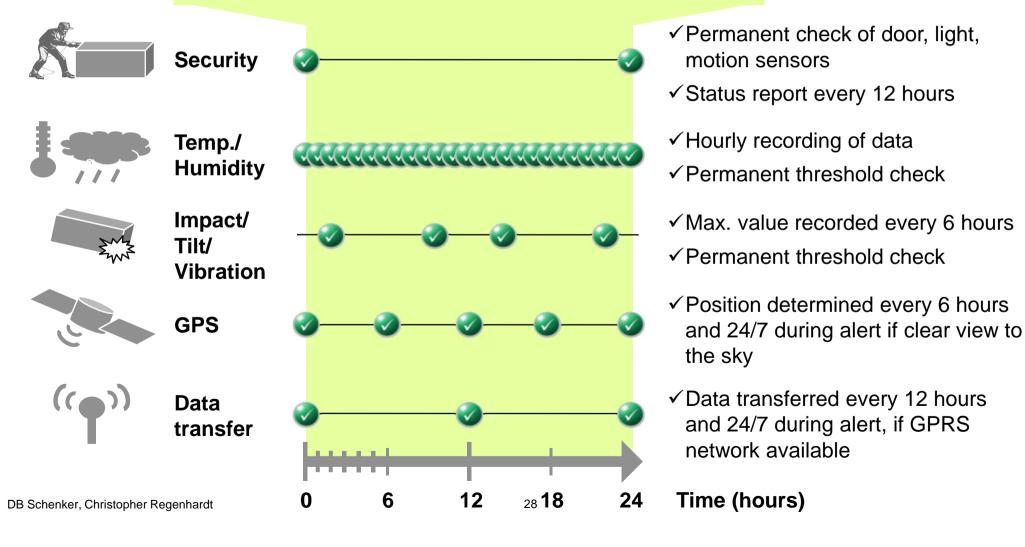
- 1) Door open/closed, Light, Motion inside, Mounting
- ²⁾ Temperature, Humidity, Impact/Shock, Vibration, Tilt
- 3) Satellite communication available upon request for data transfer at almost every point in the world incl. open sea
- 4) Full battery status needed

GPRS network



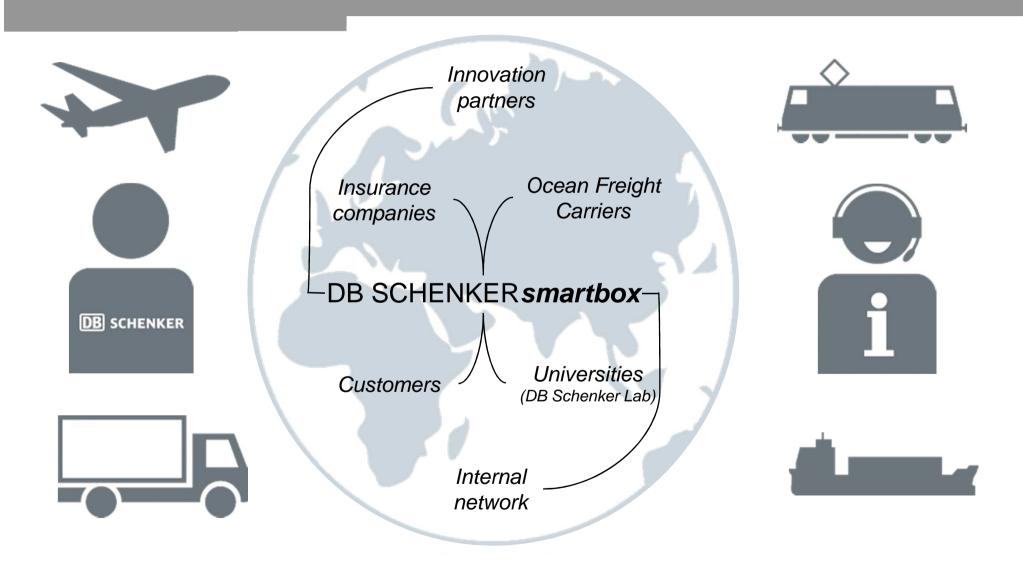
DB SCHENKER*smartbox*Standard schedule of sensor data acquisition

Individual settings possible based on customer request





DB SCHENKER *smartbox*Innovative – Efficient – Secure



DB SCHENKER smartbox **Benefits**



Transparency

- Highest level of transparency of the supply chain
- Monitoring of cargo conditions
- Increased lead time transparency
- GPS real time tracking via web (24/7...)

Savings

- Potential reduction of insurance premium
- Reduction of customer's logistics costs

Security

Protection against theft and terror

Strategic advantages

- Increased product- & data quality
- Innovation marketing
- Enhanced strategic process planning capabilities

Strong partner

- 4 years of product development
- Excellent integration experiences
- Global network of cooperation and innovation partners
- Easy and flexible installation procedures
- Worldwide available

DB Schenker: leader in sensor technology for ocean freight









Christopher Regenhardt

Corporate Product Management Ocean Freight Phone +49 201 8781-8243 Fax +49 201 8781-8472 Mobile +49 160 90558660 christopher.regenhardt @dbschenker.com

Schenker AG Alfredstrasse 81 45130 Essen / Germany www.dbschenker.com